

# NW Tyler Street Reconstruction Project – Phase 1 (2022 Construction)

NW Lyman Rd. to NW Beverly St.

#### **PROJECT SCOPE:**

- Reconstruct Tyler St. from Lyman Rd. to Paramore St.
- Add 5' sidewalks, curb & gutter, & storm sewer
- Replace 8" water line from NW Lyman Rd. to NW Paramore St.





## **Project Contact Information**



City of Topeka Public Works
David Bevens
Community Education Manager
620 SE Madison
Topeka, KS 66607
(785) 368-1642
dlbevens@topeka.org



SBB Engineering, LLC
Brian Austin, PE, PTOE
Project Manager
101 S Kansas Ave.
Topeka, KS 66603
Ph: 785-215-8630
brian.austin@sbbeng.com



# North Topeka West Neighborhood Plan

Adopted 2/26/2016

#### **Public Facilities & Services Goal:**

"Provide infrastructure and improvements to the North Topeka West neighborhood that demonstrate vitality and commitment to continued improvements in the quality of life of the residents."

"Improvements to this street are a high priority of the neighborhood and should be implemented as soon as funding is secured."

#### **North Topeka West**

Topeka, Kansas



#### **Neighborhood Plan**

An Element of the
Topeka Comprehensive Plan
A Cooperative Effort By:
The North Topeka West Neighborhood Improvement Association
&
Topeka Planning Department



ADOPTED: Topeka Planning Commission, January 25, 2016 Topeka Governing Body, February 16, 2016

North Topeka West Neighborhood Plan

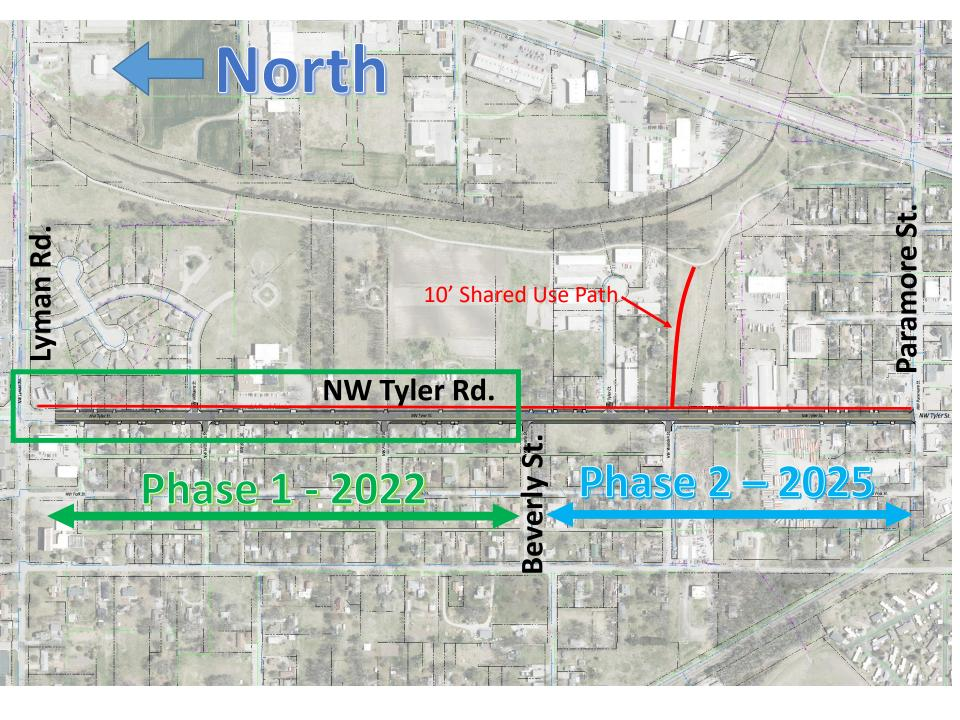


# North Topeka West Neighborhood Plan

**Guiding Principles** 

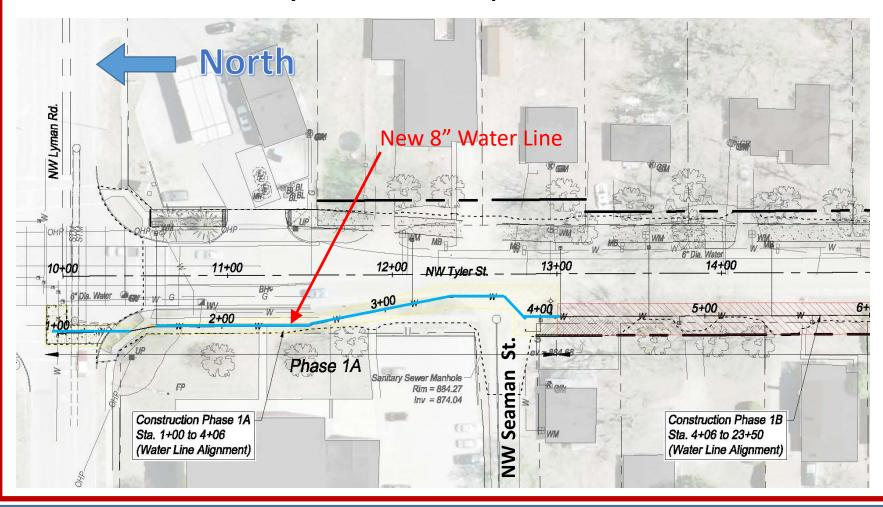
#### **Guiding Principles:**

- Create a pedestrian corridor using "Complete Streets" principles
- Capacity to support future development
- Make parks and trails more visible, accessible, and 'kid friendly'
- Eliminate ditches and add curb & gutter
- Create pedestrian streetscapes and connect to amenities
- Reduce truck traffic
- Lower vehicle speeds
- Use appropriate street width



#### 2022 - Phase 1A

Install 8" Water Line from NW Lyman to NW Seaman St. 14 Days – February/March 2022 NW Tyler St. Remains Open to Local Traffic



## 2022 - Phase 1B

Install 8" Water Line from
NW Seaman St. to NW Paramore St.
14 Days – February/March 2022
NW Tyler St. Remains Open to Local Traffic

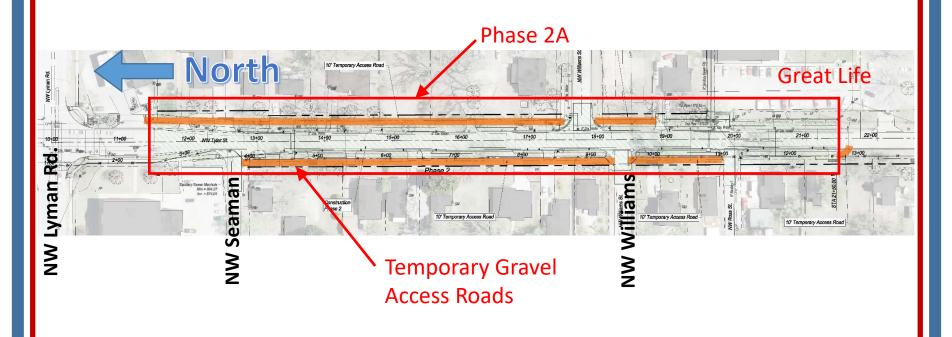


#### 2022 - Phase 2A

Install 8" Water Line from NW Beverly St. to NW Paramore St. 90 Days – March to June 2022

Construct NW Tyler from NW Seaman St. to Great Life/YMCA 90 Days – March to June 2022

NW Tyler St. Closed to Traffic. Residents Access Properties Via 10' Temporary Access Roads

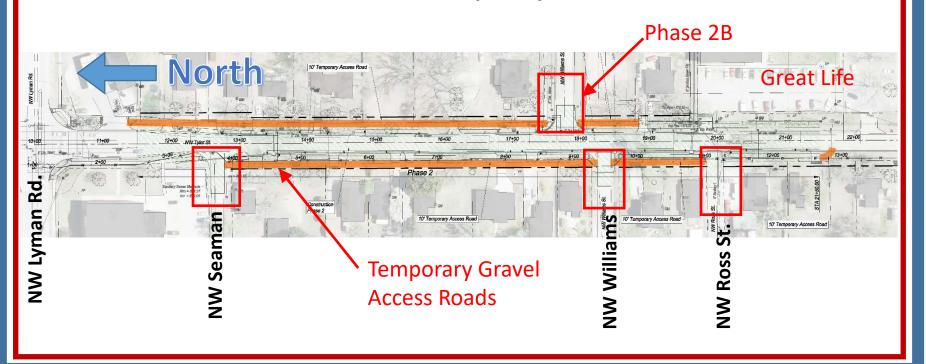


## 2022 - Phase 2B

**Construct side roads:** 

NW Seaman St.
NW Williams St.
NW Ross St.
30 Days - June/July 2022

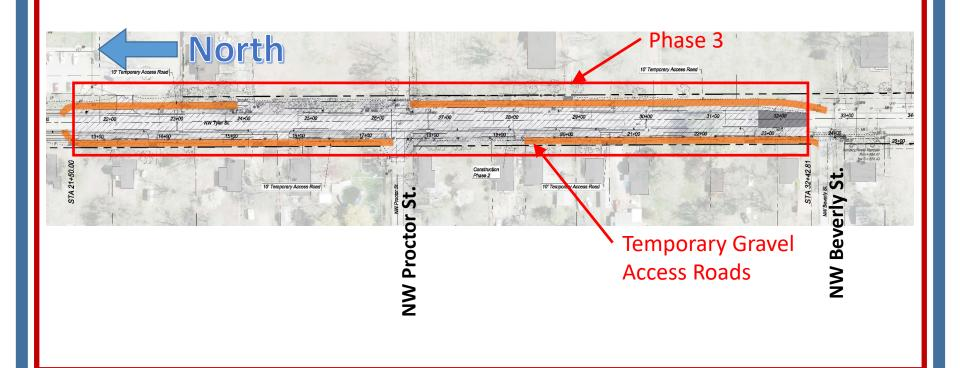
Open NW Tyler North of NW Proctor to Traffic. Remove Phase 2A Temporary Access Roads



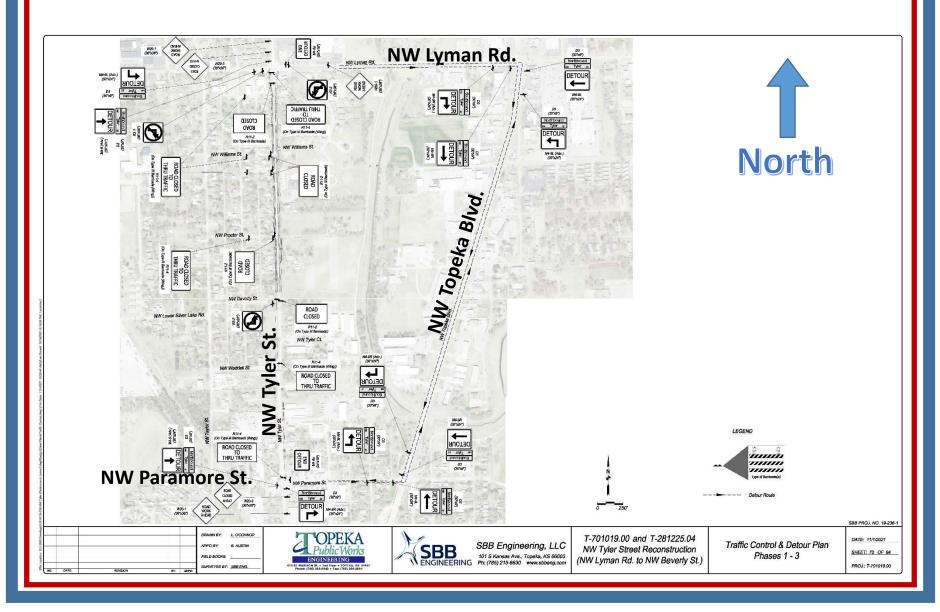
## 2022 - Phase 3

Construct NW Tyler from Great Life Recreation Center to NW Beverly St.

NW Tyler St. Closed to Traffic. Residents Access Properties Via 10' Temporary Access Roads



## **NW Tyler Detour Route**





## **Next Steps**

2021 – Design, Easement Acquisition, and Utility Relocation

2022 – Phase 1 (Lyman to Beverly)

2025 – Phase 2 (Beverly to Paramore)

You may provide comments at <a href="mailto:TylerProject@Topeka.org">TylerProject@Topeka.org</a>.

A project website is available at:

https://www.topeka.org/streetmaintenance/nw-tyler-street/.

#### **City of Topeka Public Works**

David Bevens
Community Education Manager
620 SE Madison
Topeka, KS 66607
(785) 368-1642
dlbevens@topeka.org

#### **City of Topeka Engineering**

Kristi Ericksen, PE
City Project Manager
620 SE Madison
Topeka, KS 66607
(785) 368-3842
kericksen@topeka.org

#### **SBB Engineering, LLC**

Brian Austin, PE, PTOE
Project Manager
101 S Kansas Ave.
Topeka, KS 66603
Ph: 785-215-8630
brian.austin@sbbeng.com