

HUNTOON STREET

GAGE TO HARRISON COT Project Number 701028.00



Bartlett&West \\\\)



Project Public Involvement to date

- 12th St. Post-Construction Community Meeting
 - June 20th, 2024
 - Topeka & Shawnee County Public Library
- Huntoon St. Community Open House
 - July 23rd, 2024
 - Topeka & Shawnee County Public Library
- Huntoon St. Public Meeting #1
 - September 9th, 2024



Project progress to date

- Developed website for project
 - huntoonstreetproject.org
 - huntoonstreetproject.com
 - Project information & news
 - Public Meeting information
 - Public survey
 - Interactive dashboard for comments received from the community
 - Crash data for the Huntoon St. corridor
 - Link to 12th St. webpage




Project progress to date

- Existing Pavement Condition Report
 - Pavement cores with pictures
- Existing Utility Review
- Traffic Study
 - Traffic counts
 - Accident reports and exhibits

Huntoon St. Improvements Huntoon St. Gage to Harrison | Topeka, KS Terracon Project No. 14245020

Boring Log



Safe System Approach

The 6 guiding principles are:

- 1. Death and serious injuries are unacceptable
- 2. Humans make mistakes
- 3. Humans are vulnerable
- 4. Responsibility is shared
- 5. Safety is proactive
- 6. Redundancy is crucial



Safe System Approach

The 5 overlapping strategies are:

- 1. Safer Roads
- 2. Safer Speeds
- 3. Safer People
- 4. Safer Vehicles
- 5. Post-Crash Care



CRASH ANALYSIS

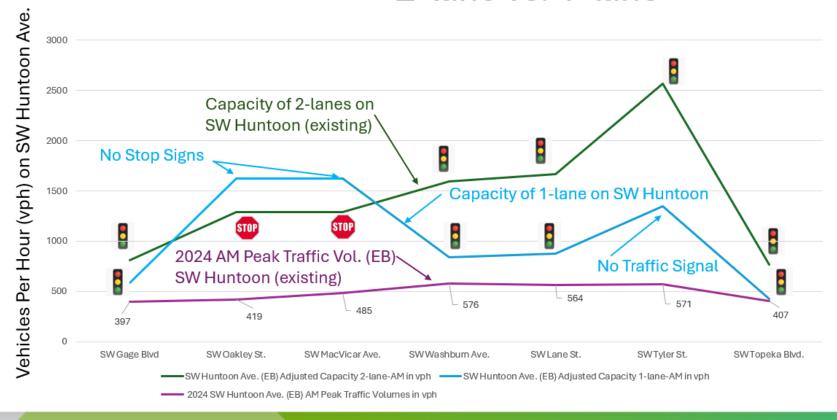




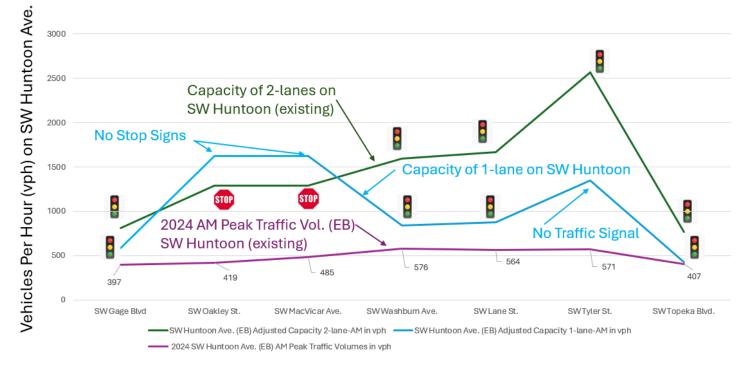
Time period: 2019 to mid-2024 (5.5 years) 337 total crashes

- 93 injury crashes (28% of total crashes)
 - Resulting in 129 injuries
- 244 property damage only crashes
- 0 fatalities

SW Huntoon Ave. (EB) Traffic Volume vs. Capacity 2-lane vs. 1-lane



SW Huntoon Ave. (EB) Traffic Volume vs. Capacity 2-lane vs. 1-lane



RESULTS:

Only One (1) Thru Lane is needed on SW Huntoon Ave. from SW Gage to SW Topeka

EXISTING PAVEMENT CONDITIONS









EXISTING PAVEMENT CONDITIONS













WHY ARE WE HERE?

- Street Maintenance vs. Complete Roadway Replacement
- Preliminary typical roadway sections for Complete Roadway Replacement
- Preliminary intersection improvements at Lakeside Dr., Western Ave., and Taylor St.
- Preliminary Traffic Study findings
- Public Engagement Summary to-date

STREET MAINTENANCE

What you get -

- Replace existing utilities
- Install new utilities, as needed
- Replace pavement from utility work and other areas in need of repair
- Replace existing concrete roadway from Gage to Lakeview
- Sidewalk infill
- Mill and overlay remaining roadway
- 3 years of construction
- Estimated \$7 to 9 million for construction (2024 dollars)

STREET MAINTENANCE

What you don't get -

- NO complete street elements
- NO street lighting
- NO shared use path
- NO roadway and pedestrian safety improvements
- NO improvements to private drives

COMPLETE ROADWAY REPLACEMENT

- New roadway
- Shared-use path, sidewalks & ramps
- One Driving Lane + Bike Lane + On-Street Parking

- Storm sewer
- Street lighting & Landscaping
- New traffic signals
- Driver and pedestrian safety improvements to intersections
- Estimated \$13 to \$14 million for construction (2024 dollars)
- City of Topeka CIP construction budget \$15.9 million (2024 dollars)

COMPLETE ROADWAY REPLACEMENT

- Exhibits available for the following preliminary roadway and pedestrian improvements
 - Intersection of Lakeside Dr. (South) and Huntoon St.
 - Intersections of Western Ave./Taylor St. and Huntoon St.
 - Pedestrian crossings along Huntoon St.

PROJECT OPTIONS SURVEY

- Option 1 Street Maintenance Only
- Option 2 Full Design with a single-lane configuration plus Complete Streets Elements
- Option 3 Full Design with a two-lane configuration plus Complete Streets Elements
 - Shared-use path only. No bike lanes, No on-street parking

