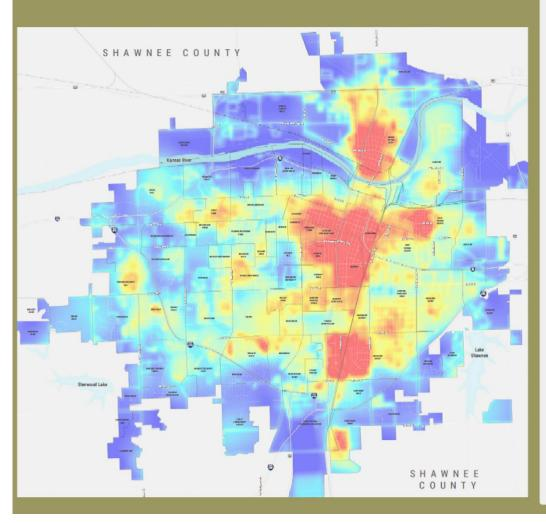
PEDESTRIAN PLAN



Highest Demand



HIGH WEIGHT:

BUS ROUTES
INTENSIVE CARE NHOODS
PARKS & TRAILS
SCHOOLS
STREETS WITHOUT S/W

LOWER WEIGHT:

BUSY STREETS

COMMERCIAL PARCELS

COMMUNITY/SR CENTERS

HIGH DENSITY RESIDENTIAL

MAJOR DESTINATIONS

AT RISK NEIGHBORHOODS

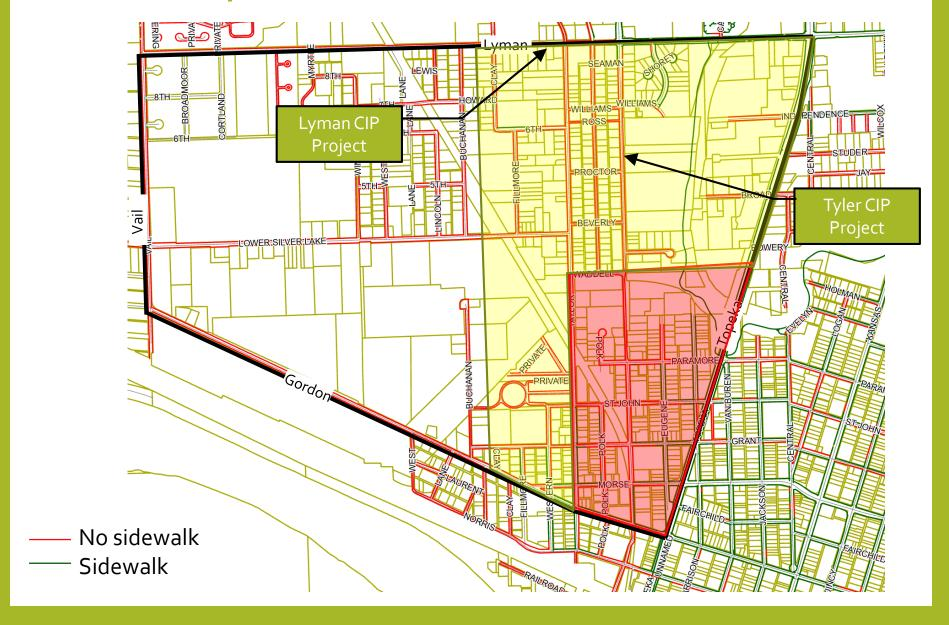
Priority Improvement Locations

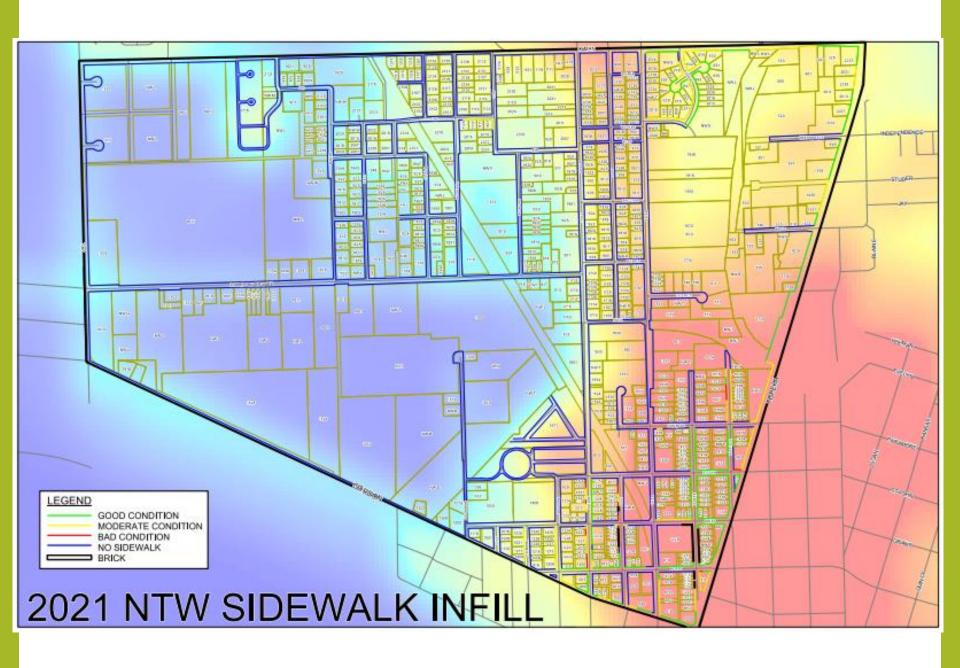
Based on levels of pedestrian demand, proximity of schools, corridors and complete streets linkages plus magnitude of needed improvements and anticipated funding (see page 165 for assumptions), the top ranked improvement locations include those shown in Table 4 below. Appendix I-A (pg. 165-196) includes detailed project and cost estimate information and locational map by neighborhood. Appendix I-B (pg. 197-198) lists the inventory questions.

Table 4 – Priorities	
GROUP A - High Areas of Pedestrian Demand WITH So	
Area	Priority Years*
North Topeka East (Quincy)	2016-2020
Central Park (Robinson)	2017-2020
East Topeka North (Scott Magnet)	2018-2020
Elmhurst (Lowman Hill)	2019-2020
Old Town (Topeka High)	2019-2020
GROUP B - High Areas of Pedestrian Demand WITHOL	JT Schools
Area	Priority Years*
North Topeka West	2021-2022
Downtown	2021-2022
Historic Holliday Park	2022-2023
Tennessee Town	2022-2023
GROUP C - Lower Areas of Pedestrian Demand WITH S	Schools
Area	Priority Years*
Central Highland Park (Highland Park Central)	2023-2024
Oakland (State Street / Chase)	2023-2024
Highland Crest (Eisenhower/ Ross)	2024-2025
GROUP D - Lower Areas of Pedestrian Demand WITHOUT Schools	
Area	Priority Years*
East Topeka South	2024-2025
GROUP E - Corridors/ Complete Street Linkages/ Futu	re Areas
Area	Priority Years*
29 th Street	2016 - 2025
Topeka Boulevard	2016 - 2025
Gage Boulevard	2016 - 2025
SW 10 th Street	2016 - 2025
SW 17 th Street	2016 - 2025
Jardine MS/ES	2016 - 2025
Other/Future Areas	2016 - 2025

^{*}Impacted by funding availability

North Topeka West NIA Area





2021 additional potential locations:

- Topeka Blvd
 - Finishing 29th-37th
 - North of 29th
- Jardine area sidewalks around the school